

# 9.23 TOWNSHIP OF VERNON

This section presents the jurisdictional annex for the Township of Vernon. The annex includes a general overview of the Township of Vernon; an assessment of the Township of Vernon's risk, vulnerability, and mitigation capabilities; and a prioritized action plan to implement prior to a disaster to reduce future losses and achieve greater resilience to natural hazards.

# 9.23.1 Hazard Mitigation Planning Team

The Township of Vernon followed the planning process described in Section 2 (Planning Process). This annex was developed over the course of several months with input from many jurisdiction representatives. All departments were asked to contribute to the annex development through reviewing and contributing to the capability assessment, reporting on the status of previously identified actions, and participating in action identification and prioritization. The coronavirus pandemic resulted in a strain on local resources that limited some participation, but every effort was made to connect with staff and stakeholders and gain diverse input. Due to safety precautions, all meetings were held virtually. The following table summarizes who participated and in what capacity. Additional documentation on the municipality's planning process through Planning Partnership meetings is included in Section 2 (Planning Process) and Appendix C (Meeting Documentation).

Primary Poin	nt of Contact	Alternate Point of Contact				
Name / Title: Ken Clark, OE		Name / Title: Dan Young, Deputy OEM Coordinator/Police				
Address: 21 Church Street, Vernon, NJ 07462 Phone Number: (973) 600-7612		Chief Address: 21 Church Street, Vernon, NJ 07462				
Email: kenclark213@gmail.c		Phone Number: 973-764-6155				
		Email: dyoung43@vernonpolice.com				
NFIP Floodplain Administ	rator					
	Name / Title: Robert Westenberger, Construction Official					
Address: 21 Church Street V						
Phone Number: (973) 764-40 Email: rwestenberger@verno						
Name	Title	Method of Participation				
Ken Clark	OEM Coordinator	Provided data and information for the annex update; contributed to the mitigation strategy; attended the kickoff meeting, annex training, risk assessment meeting and mitigation strategy workshop				
Den Verme	Dep OEM Coordinator	Attended the annex training, risk assessment meeting and mitigation strategy workshop				
Dan Young	PD Chief					

# Table 9.23-1. Hazard Mitigation Planning Team

# 9.23.2 Jurisdiction Profile

Vernon Township is located in the northeast corner of Sussex County. It has a total area of 70.6 square miles. The Township is most populous municipalities and has the largest area in the county. It is bordered to the north by New York State, to the south by Hardyston Township, to the east by Passaic County, and to the west by Wantage Township. The following unincorporated communities are located within the Township: Owens, Willow Brook, Wantage, Independence Corner, McAfee, Sand Hills, Glenwood, Vernon Valley, DeKays, Highlands Lakes, Kampe, Cherry Ridge, and Wawayanda. There are many ponds and streams located throughout the Township and include, but not limited to: Highland Lake, Wawayanda Lake, Lake Wildwood,





Double Kill, Wawayanda Creek, Pochuck Creek and its tributaries, Black Creek and its tributaries, and the Wallkill River.

According to the U.S. Census, the 2010 population for the Township of Vernon was 23,943. The estimated 2019 population was 21,989, an 8.16 percent decrease from the 2010 Census. Data from the 2019 U.S. Census American Community Survey indicate that 4.4 percent of the population is 5 years of age or younger and 13.7 percent is 65 years of age or older. Communities must deploy a support system that enables all populations to safely reach shelters or to quickly evacuate a hazard area.

# 9.23.3 Growth/Development Trends

Understanding how past, current, and projected development patterns have or are likely to increase or decrease risk in hazard areas is a key component to understanding a jurisdiction's overall risk to its hazards of concern. Table 9.22-2 summarizes recent and expected future development trends, including major residential/commercial development and major infrastructure development. The figures at the end of this annex illustrate the geographically-delineated hazard areas and the location of potential new development.

Type of Development	20	15	20	16	2(	)17	20	18	20	19
Numbe	Number of Building Permits for New Construction Issued Since the Previous HMP									
	Total	Within SFHA	Total	Within SFHA	Total	Within SFHA	Total	Within SFHA	Total	Within SFHA
Single and Two-Family Units	7	0	5	0	7	0	8	0	3	0
Multi-Family	0	0	0	0	0	0	0	0	0	0
Other (commercial, mixed- use, etc.)	1	0	0	0	0	0	0	0	0	0
Property or Development Name	of # of Units / and/or block Known Hazard Sta							ption / us of opment		
R	ecent Ma	jor Develo	pment ar	d Infrastr	ructure fr	om 2015 t	o Present			
No major developments constru	icted.									
Known or	Anticipa	ted Major	Develop	nent and ]	Infrastru	cture in th	e Next Fi	ve (5) Yea	rs	
No major developments anticip	ated.									

#### Table 9.23-2. Recent and Expected Future Development

\* Only location-specific hazard zones or vulnerabilities identified.

SFHA = Special Flood Hazard Area

# 9.23.4 Capability Assessment

Section 5 (Capability Assessment) describes the components included in the capability assessment and their significance for hazard mitigation planning. The Township of Vernon performed an inventory and analysis of existing capabilities, plans, programs, and policies that enhance its ability to implement mitigation strategies. This section summarizes the following findings of the assessment for this jurisdiction:

- An assessment of legal and regulatory capabilities
- Development and permitting capabilities
- An assessment of fiscal capabilities
- An assessment of education and outreach capabilities
- Information on NFIP compliance





- Classification under various community mitigation programs
- The community's adaptive capacity for the impacts of climate change

For a community to succeed in reducing long-term risk, hazard mitigation must be integrated into the day-today local government operations. As part of this planning effort, planning/policy documents were reviewed, and each jurisdiction was surveyed to obtain a better understanding of their progress in plan integration. Areas with current mitigation integration are summarized below. The Township of Vernon identified specific integration activities that will be incorporated into municipal procedures; these actions are included in the updated mitigation strategy.

#### PLANNING, LEGAL AND REGULATORY CAPABILITY

The table below summarizes the legal and regulatory tools that are available to the Township of Vernon and where hazard mitigation has been integrated.

		Authority that		Have aspects of the HMP been integrated into your codes/ordinances/plans?			
	enforces Do you have (Federal, State, this? Regional, County (Yes/No) Local)		Is this State Mandated?	If yes- how? Describe in comments.	If no - add Mitigation Action #, if applicable.		
Codes, Ordinances, & Requirements							
Building Code	Yes	State & Local	Yes	No	-		
<ul> <li>State mandated on local level under NJA Adopted 9/3/2019</li> <li>The Construction Department is respons 52:27D-119 et seq.).</li> </ul> Zoning Code		Ŭ					
Comment: • State permissive on local level. Per State Power to zone, requires all jurisdictions has adopted the land use element and m	to have current zo						
The Land Use Department and Engineer	ring Department a	re responsible for this c		ce with Code Ch	apter 330.		
			Yes – if				
Subdivisions	Yes	Local	municipality has a Planning Board	No	-		
Subdivisions Comment: P.L.1975, c.291 (C.40:55D-47): 40:55D The governing body may by ordinance r the filing of such plats with the county re condition for the issuance of a permit fo or two dwelling-unit buildings shall be e of adjustment shall substitute for that of or site plan pursuant to subsection 63b. freeholders of any county having a count by said county planning board and for t and limited hereinafter in this section. The	-37. Grant of pow equire approval of cording officer an r any development xxempt from such s the planning board of this act. Dictat y planning board	er; referral of proposea f subdivision plats by re d approval of site plans , except that subdivision ite plan review and app d whenever the board of ed by the Municipal Lai shall provide for the re	has a Planning Board I ordinance; cou solution of the p s by resolution on or individual lu roval; provided f adjustment has nd Use Law. NJ eview of all suba	nty planning boa lanning board as f the planning bo ot applications fo that the resolutio jurisdiction over Statute 40:27-6.2 Vivisions of land w	a condition for ard as a r detached one on of the board r a subdivision 2 - the board of vithin the count		
Comment: P.L.1975, c.291 (C.40:55D-47): 40:55D The governing body may by ordinance r the filing of such plats with the county re condition for the issuance of a permit fo or two dwelling-unit buildings shall be e of adjustment shall substitute for that of or site plan pursuant to subsection 63b. freeholders of any county having a count by said county planning board and for t and limited hereinafter in this section.	-37. Grant of pow equire approval of cording officer an r any development xxempt from such s the planning board of this act. Dictat y planning board	er; referral of proposea f subdivision plats by re d approval of site plans , except that subdivision ite plan review and app d whenever the board of ed by the Municipal Lai shall provide for the re	has a Planning Board I ordinance; cou solution of the p s by resolution on or individual lu roval; provided f adjustment has nd Use Law. NJ eview of all suba	nty planning boa lanning board as f the planning bo ot applications fo that the resolutio jurisdiction over Statute 40:27-6.2 Vivisions of land w	a condition for ard as a r detached one on of the board r a subdivision 2 - the board of vithin the count		

# Table 9.23-3. Planning, Legal and Regulatory Capability



		Authority that		Have aspects of the HMP been integrated into your codes/ordinances/plans?	
	Do you have this? (Yes/No)	enforces (Federal, State, Regional, County, Local)	Is this State Mandated?	If yes- how? Describe in comments.	If no - add Mitigation Action #, if applicable.
<ul> <li>See Title 7 of the NJ Administrative Co</li> <li>This ordinance follows Code Chapter 3</li> </ul>					
Post-Disaster Recovery	No	Local	No	No	-
Comment:					
Real Estate Disclosure	No	State, Division of Consumer Affairs	Yes	No	-
<b>Comment:</b> N.J.A.C. 13:45A-29.1 - Before signing (POS) approved by the New Jersey Real Estate Co improvements, fees for services and amenities, the and police, as well as any hazards, risks or nuisan	mmission. The POS type of title and ow	5 provides information s nership interest being o	such as estimated offered, its proxis	d completion date	es for
Growth Management	No	N/A	Yes – if municipality has a Planning Board	No	-
Comment: • State Mandated on a municipal level. S Redevelopment Plan provides for the d of state environmental regulations mak	elineation of Growt	h Areas and Environs;	Use of the endor management st	sed plans in the i	
Site Plan Review	Yes	Local	Yes – if municipality has a Planning Board	No	-
review. NJ Statute 40:27-6,2: The boar of all subdivisions of land within the co county road or drainage facilities as se boards shall have a complete file of the shall file with the county planning boar date of this act and shall notify the cou which affects lands adjoining county r proposed facilities or public lands show county planning board at least 10 days	nunty by said county t forth and limited l planning and zonin d a copy of the plan nty planning board oads or other county wn on the county m	y planning board and for hereinafter in this section of ordinances of all mur- uning and zoning ordina of the introduction of a y lands, or lands lying w aster plan or official co	or the approval c on. 40:27-6.10 I nicipalities in th unces of the mun my revision or a within 200 feet o unty map. Such	of those subdivision order that cour e county, each m icipality in effect mendment of suc f a municipal bo notice shall be g	ons affecting nty planning unicipal clerk on the effective h an ordinance
<ul><li>the official notice of the public hearing</li><li>The Land Use Department and Engineer</li></ul>		by of the proposed ordin	ance.		iven to the l of a copy of
<ul> <li>the official notice of the public hearing</li> <li>The Land Use Department and Engine 333-Article VI.</li> </ul>	ering Department a	by of the proposed ordin re responsible for these	ance. requirements in	compliance with	iven to the l of a copy of
the official notice of the public hearing The Land Use Department and Engine 333-Article VI. Environmental Protection Comment: Vernon Township is located in both the	ering Department a. Yes Highlands Preserv	y of the proposed ordin re responsible for these Regional/Local vation and Planning Are	ance. requirements in No eas. The Townsh	compliance with	iven to the l of a copy of n Code Chapter -
the official notice of the public hearing The Land Use Department and Engined 333-Article VI. Environmental Protection Comment: Vernon Township is located in both the ordinances reflect initiatives to protect water resol	ering Department a. Yes Highlands Preserv	y of the proposed ordin re responsible for these Regional/Local vation and Planning Are d, and promote compation Federal, State &	ance. requirements in No eas. The Townsh	compliance with	iven to the l of a copy of a Code Chapter - ning and zoning 2021-Vernon-
the official notice of the public hearing The Land Use Department and Engined 333-Article VI. Environmental Protection Comment: Vernon Township is located in both the ordinances reflect initiatives to protect water resor Flood Damage Prevention Comment: The NJ State Law Flood Area Control A federal acts to support minimization of floodplain ordinances of each municipy the NFIP requires a floodplain ordinan- effective June 20, 2016.	ering Department a. Yes Highlands Preserv urces, preserve land Yes Act (N.J.S.A. 58:16d flood losses. They ality must be review the review	by of the proposed ordin re responsible for these Regional/Local pation and Planning Are d, and promote compati Federal, State & Local A-52) and the National do not require local add red for compliance with r the Flood Control Haz	nance. requirements in No eas. The Townsh ble uses. Yes Flood Control A option but as enj these regulation gards Act were a	n compliance with No ip's master plann No ct of 1968 (NFIF forced by the NJI s. In addition, p	iven to the l of a copy of a Code Chapter 
the official notice of the public hearing The Land Use Department and Engined 333-Article VI. Environmental Protection Comment: Vernon Township is located in both the ordinances reflect initiatives to protect water resol Flood Damage Prevention Comment: The NJ State Law Flood Area Control A federal acts to support minimization of floodplain ordinances of each municipa the NFIP requires a floodplain ordinance	ering Department a. Yes Highlands Preserv urces, preserve land Yes Act (N.J.S.A. 58:16d flood losses. They ality must be review the review	by of the proposed ordin re responsible for these Regional/Local pation and Planning Are d, and promote compati Federal, State & Local A-52) and the National do not require local add red for compliance with r the Flood Control Haz	nance. requirements in No eas. The Townsh ble uses. Yes Flood Control A option but as enj these regulation gards Act were a	n compliance with No ip's master plann No ct of 1968 (NFIF forced by the NJI s. In addition, p	iven to the l of a copy of a Code Chapter 
the official notice of the public hearing The Land Use Department and Engined 333-Article VI. Environmental Protection Comment: Vernon Township is located in both the ordinances reflect initiatives to protect water resor Flood Damage Prevention Comment: The NJ State Law Flood Area Control A federal acts to support minimization of floodplain ordinances of each municipa the NFIP requires a floodplain ordinance effective June 20, 2016. The Construction Official is responsible Wellhead Protection Comment: Vernon Township has several well head	ering Department a. Yes Highlands Preserve urces, preserve land Yes Act (N.J.S.A. 58:164 flood losses. They ality must be review ucce. Regulations for e for this ordinance Yes d protection areas.	y of the proposed ordin re responsible for these Regional/Local vation and Planning Are d, and promote compati Federal, State & Local A-52) and the National do not require local add red for compliance with r the Flood Control Haz in compliance with Con State/Local	nance. requirements in No vas. The Townsh ble uses. Yes Flood Control A option but as eny these regulation tards Act were a de Chapter 275. No	compliance with No ip's master plann No ct of 1968 (NFIF forced by the NJI is. In addition, p dopted in 2007 a No	iven to the l of a copy of a Code Chapter 
the official notice of the public hearing The Land Use Department and Engined 333-Article VI. Environmental Protection Comment: Vernon Township is located in both the ordinances reflect initiatives to protect water resor Flood Damage Prevention Comment: The NJ State Law Flood Area Control A federal acts to support minimization of floodplain ordinances of each municipe the NFIP requires a floodplain ordinan- effective June 20, 2016. The Construction Official is responsible Wellhead Protection Comment: Vernon Township has several well head permit applications in the Highlands Preservation	ering Department a. Yes Highlands Preserve urces, preserve land Yes Act (N.J.S.A. 58:164 flood losses. They ality must be review ucce. Regulations for e for this ordinance Yes d protection areas.	y of the proposed ordin re responsible for these Regional/Local vation and Planning Are d, and promote compati Federal, State & Local A-52) and the National do not require local add red for compliance with r the Flood Control Haz in compliance with Con State/Local	nance. requirements in No vas. The Townsh ble uses. Yes Flood Control A option but as eny these regulation tards Act were a de Chapter 275. No	compliance with No ip's master plann No ct of 1968 (NFIF forced by the NJI is. In addition, p dopted in 2007 a No	iven to the l of a copy of a Code Chapter 
the official notice of the public hearing The Land Use Department and Engined 333-Article VI. Environmental Protection Comment: Vernon Township is located in both the ordinances reflect initiatives to protect water resor Flood Damage Prevention Comment: The NJ State Law Flood Area Control A federal acts to support minimization of floodplain ordinances of each municipe the NFIP requires a floodplain ordinan- effective June 20, 2016. The Construction Official is responsible Wellhead Protection Comment: Vernon Township has several well head permit applications in the Highlands Preservation Emergency Management	ering Department a. Yes Highlands Preserv urces, preserve land Yes Act (N.J.S.A. 58:16 <i>i</i> flood losses. They flity must be review ice. Regulations for e for this ordinance Yes d protection areas. Area Yes	by of the proposed ordin re responsible for these Regional/Local pation and Planning Are d, and promote compati Federal, State & Local A-52) and the National do not require local add the for compliance with r the Flood Control Haz in compliance with Con State/Local The identification of we State & Local	ance. requirements in No eas. The Townsh ble uses. Yes Flood Control A option but as enj these regulation cards Act were a de Chapter 275. No Ilhead protectio No	compliance with No ip's master plann No ct of 1968 (NFIF forced by the NJI forced by the NJI forced by the NJI forced in 2007 a No n areas are requi	iven to the l of a copy of a Code Chapter 
the official notice of the public hearing The Land Use Department and Engined 333-Article VI. Environmental Protection Comment: Vernon Township is located in both the ordinances reflect initiatives to protect water resor Flood Damage Prevention Comment: The NJ State Law Flood Area Control A federal acts to support minimization of floodplain ordinances of each municipa the NFIP requires a floodplain ordinance effective June 20, 2016. The Construction Official is responsible	ering Department a. Yes Highlands Preserv urces, preserve land Yes Act (N.J.S.A. 58:16 <i>i</i> flood losses. They flity must be review ice. Regulations for e for this ordinance Yes d protection areas. Area Yes	by of the proposed ordin re responsible for these Regional/Local pation and Planning Are d, and promote compati Federal, State & Local A-52) and the National do not require local add the for compliance with r the Flood Control Haz in compliance with Con State/Local The identification of we State & Local	ance. requirements in No eas. The Townsh ble uses. Yes Flood Control A option but as enj these regulation cards Act were a de Chapter 275. No Ilhead protectio No	compliance with No ip's master plann No ct of 1968 (NFIF forced by the NJI forced by the NJI forced by the NJI forced in 2007 a No n areas are requi	iven to the l of a copy of a Code Chapter 





		Authority that		Have aspects of the HMP been integrated into your codes/ordinances/plans?	
	Do you have this? (Yes/No)	enforces (Federal, State, Regional, County, Local)	Is this State Mandated?	If yes- how? Describe in comments.	If no - add Mitigation Action #, if applicable.
Disaster Recovery Ordinance	No	Local	No	-	-
Comment:					
Disaster Reconstruction Ordinance	No	Local	No	-	-
Comment:					
Other: NFIP Freeboard	Yes	State & Local	No	No	2021-Vernon
Comment:					004
• Other [Special Purpose Ordinances (i.e.,	No	Local	No		
sensitive areas, steep slope)] Comment: The Land Use Department and Engine				- compliance with (	- Code Chapter
330-Article XII and slopes, environmental sensitiv	0 1	re responsible for these	orainances in c		oue Chapter
Planning Documents					
Comprehensive / Master Plan	Yes	Local	Yes	-	-
developments, parkways, playgrounds, the general location and extent of fores water supply, sanitary and drainage fa important to the development of the co- municipalities within the county in any advise the board of chosen freeholders around turnes. Par State of NL Municipa	cilities, or the prote inty. The county plo matters whatsoever with respect to the	as, and open-developm ection of urban develop unning board shall enco which may concern the formulation of developm	ent areas for pu ment, and such purage the co-op e integrity of the ment programs a	rposes of conserv other features as eration of the loc county master pl and budgets for c	vation, food and may be al lan and to apital
<ul> <li>the general location and extent of fores water supply, sanitary and drainage fa important to the development of the communicipalities within the county in any advise the board of chosen freeholders expenditures. Per State of NJ Municipal components of a municipal Master Pla Further, all zoning ordinances must be</li> <li>The Land Use Department and Engine Update.</li> </ul>	cilities, or the proto anty. The county pla matters whatsoever with respect to the al Land Use Law (M and requires that consistent with the ering Department a	as, and open-developm ection of urban develop unning board shall enco which may concern tha formulation of developm (LUL) L. 1975, s. 2, eff each municipality prepa Master Plan or will no re responsible for this p	ent areas for pu ment, and such urage the co-op e integrity of the nent programs a Aug 1, 1976 40: are a master pla t be benefitted fi olan in complian	rposes of conserv other features as eration of the loc county master pl ind budgets for c 55D-28 provides n and update it er om a presumption	vation, food and may be al lan and to apital the required very 6 years. n of validity.
the general location and extent of fores water supply, sanitary and drainage fa important to the development of the co- municipalities within the county in any advise the board of chosen freeholders expenditures. Per State of NJ Municipal components of a municipal Master Pla Further, all zoning ordinances must be The Land Use Department and Engine Update. Capital Improvement Plan	cilities, or the proto unty. The county pla matters whatsoever with respect to the al Land Use Law (M n and requires that consistent with the ering Department a Yes	as, and open-developm ection of urban develop unning board shall enco which may concern the formulation of develop LUL) L. 1975, s. 2, eff each municipality prepa Master Plan or will not	ent areas for pu ment, and such urage the co-op e integrity of the nent programs a Aug 1, 1976 40: are a master pla t be benefitted fi	rposes of conserv other features as eration of the loc county master pl ind budgets for c 55D-28 provides n and update it er om a presumption	vation, food and may be al lan and to apital the required very 6 years. n of validity.
the general location and extent of fores water supply, sanitary and drainage fa important to the development of the co- municipalities within the county in any advise the board of chosen freeholders expenditures. Per State of NJ Municipal components of a municipal Master Pla Further, all zoning ordinances must be The Land Use Department and Engine Update. Capital Improvement Plan	cilities, or the proto unty. The county pla matters whatsoever with respect to the al Land Use Law (M n and requires that consistent with the ering Department a Yes	as, and open-developm ection of urban develop unning board shall enco which may concern tha formulation of developm (LUL) L. 1975, s. 2, eff each municipality prepa Master Plan or will no re responsible for this p	ent areas for pu ment, and such urage the co-op e integrity of the nent programs a Aug 1, 1976 40: are a master pla t be benefitted fi olan in complian	rposes of conserv other features as eration of the loc county master pl ind budgets for c 55D-28 provides n and update it er om a presumption	vation, food and may be al lan and to apital the required very 6 years. n of validity.
the general location and extent of fores water supply, sanitary and drainage fa important to the development of the co- municipalities within the county in any advise the board of chosen freeholders expenditures. Per State of NJ Municipa components of a municipal Master Pla Further, all zoning ordinances must be The Land Use Department and Engine Update. Capital Improvement Plan Comment: The Administrator is responsible for the	cilities, or the proto unty. The county pla matters whatsoever with respect to the al Land Use Law (M n and requires that consistent with the ering Department a Yes	as, and open-developm ection of urban develop unning board shall enco which may concern tha formulation of developm (LUL) L. 1975, s. 2, eff each municipality prepa Master Plan or will no re responsible for this p	ent areas for pu ment, and such urage the co-op e integrity of the nent programs a Aug 1, 1976 40: are a master pla t be benefitted fi olan in complian	rposes of conserv other features as eration of the loc county master pl ind budgets for c 55D-28 provides n and update it er om a presumption	vation, food and may be al lan and to apital the required very 6 years. n of validity.
the general location and extent of fores water supply, sanitary and drainage fa important to the development of the co- municipalities within the county in any advise the board of chosen freeholders expenditures. Per State of NJ Municipal components of a municipal Master Pla Further, all zoning ordinances must be The Land Use Department and Engine Update. Capital Improvement Plan Comment: The Administrator is responsible for the Disaster Debris Management Plan	cilities, or the proto inty. The county pla matters whatsoever with respect to the il Land Use Law (M n and requires that consistent with the ering Department a Yes is plan.	as, and open-developm ection of urban develop unning board shall enco which may concern tha formulation of developn (LUL) L. 1975, s. 2, eff each municipality prep Master Plan or will not re responsible for this p Local	ent areas for pu ment, and such urage the co-op e integrity of the nent programs a Aug 1, 1976 40: are a master pla t be benefitted fr olan in complian No	rposes of conserv other features as eration of the loc county master pl ind budgets for c 55D-28 provides n and update it er om a presumption	vation, food and may be al lan and to apital the required very 6 years. n of validity.
the general location and extent of fores water supply, sanitary and drainage fa important to the development of the con municipalities within the county in any advise the board of chosen freeholders expenditures. Per State of NJ Municipal components of a municipal Master Pla Further, all zoning ordinances must be The Land Use Department and Engine Update. Capital Improvement Plan Comment: The Administrator is responsible for the Disaster Debris Management Plan Comment: December 2020- adopted	cilities, or the proto inty. The county pla matters whatsoever with respect to the il Land Use Law (M n and requires that consistent with the ering Department a Yes is plan.	as, and open-developm ection of urban develop unning board shall enco which may concern tha formulation of developn (LUL) L. 1975, s. 2, eff each municipality prep Master Plan or will not re responsible for this p Local	ent areas for pu ment, and such urage the co-op e integrity of the nent programs a Aug 1, 1976 40: are a master pla t be benefitted fr olan in complian No	rposes of conserv other features as eration of the loc county master pl ind budgets for c 55D-28 provides n and update it er om a presumption	vation, food and may be al lan and to apital the required very 6 years. n of validity.
the general location and extent of fores water supply, sanitary and drainage fa important to the development of the con- municipalities within the county in any advise the board of chosen freeholders expenditures. Per State of NJ Municipal components of a municipal Master Pla Further, all zoning ordinances must be The Land Use Department and Engine Update. Capital Improvement Plan Comment: The Administrator is responsible for the Disaster Debris Management Plan Comment: December 2020- adopted Floodplain or Watershed Plan	cilities, or the protounty. The county pla matters whatsoever with respect to the of Land Use Law (M n and requires that consistent with the ering Department a Yes is plan. Yes Yes	as, and open-developm ection of urban develop unning board shall enco- which may concern the formulation of developm (LUL) L. 1975, s. 2, eff. each municipality prepa Master Plan or will not re responsible for this p Local State & Local County & Local	ent areas for pu ment, and such urage the co-op e integrity of the nent programs a Aug 1, 1976 40: are a master pla t be benefitted fr olan in complian No No No	rposes of conserv other features as eration of the loc county master pl and budgets for c 55D-28 provides n and update it er om a presumption ce with the 2010 - - No	vation, food and may be al lan and to apital the required very 6 years. n of validity.
the general location and extent of fores water supply, sanitary and drainage fa important to the development of the con- municipalities within the county in any advise the board of chosen freeholders expenditures. Per State of NJ Municipal components of a municipal Master Pla Further, all zoning ordinances must be The Land Use Department and Engine Update. Capital Improvement Plan Comment: The Administrator is responsible for th Disaster Debris Management Plan Comment: December 2020- adopted Floodplain or Watershed Plan Comment: The Engineering Department is responsible Stormwater Management Plan	cilities, or the protounty. The county pla matters whatsoever with respect to the of Land Use Law (M n and requires that consistent with the ering Department a Yes is plan. Yes Yes	as, and open-developm ection of urban develop unning board shall enco- which may concern the formulation of developm (LUL) L. 1975, s. 2, eff. each municipality prepa Master Plan or will not re responsible for this p Local State & Local County & Local	ent areas for pu ment, and such urage the co-op e integrity of the nent programs a Aug 1, 1976 40: are a master pla t be benefitted fr olan in complian No No No	rposes of conserv other features as eration of the loc county master pl and budgets for c 55D-28 provides n and update it er om a presumption ce with the 2010 - - No	vation, food and may be al lan and to apital the required very 6 years. n of validity.
the general location and extent of fores water supply, sanitary and drainage fa important to the development of the con- municipalities within the county in any advise the board of chosen freeholders expenditures. Per State of NJ Municipal components of a municipal Master Pla Further, all zoning ordinances must be • The Land Use Department and Engine Update. Capital Improvement Plan Comment: The Administrator is responsible for th Disaster Debris Management Plan Comment: December 2020- adopted Floodplain or Watershed Plan Comment: The Engineering Department is respon Stormwater Management Plan Comment: • The Stormwater Management rules (N. the required components of regional an design and performance standards for include groundwater recharge, runoffa consideration, the use of nonstructural impervious surfaces, minimizing the us requirements for groundwater recharge of major development to be located wit without prior authorization from the D	cilities, or the protounty. The county pla matters whatsoever with respect to the and Use Law (M and requires that consistent with the ering Department a Yes is plan. Yes sible for this plan in Yes J.A.C. 7:8) rules we domunicipal stormy new (proposed) dev puantity controls, an stormwater manage e of stormwater runog hin or to discharge epartment under the	as, and open-development ection of urban developmenting board shall enco- which may concern the formulation of development formulation of development (LUL) L. 1975, s. 2, eff each municipality preper Master Plan or will not re responsible for this p Local State & Local County & Local County & Local County & Local compliance with Code Local ere published in the Feb water management plan elopment. The design a nd runoff quality control es, preserving natural a f quantity control, storm runoff from the major a e Flood Hazard Area Co	ent areas for pui ment, and such urage the co-op e integrity of the ment programs a Aug 1, 1976 40: are a master plat t be benefitted fr olan in complian No No No Chapter 275-3. Yes Pruary 2, 2004 N s and establish in nd performance ls. The rules em ling minimizing lrainage feature mwater runoff qu levelopment into ontrol Act Rules	rposes of conserv other features as eration of the loc county master pl and budgets for c 55D-28 provides n and update it er om a presumption ce with the 2010 - - No 4. U Register. These the stormwater must standards for new phasize, as a print disturbance, minu s, etc. The rules a tality control, and a 300-foot ripar , N.J.A.C. 7:13.	vation, food and may be al an and to apital the required very 6 years. n of validity. Master Plan - - - - - - - - - - - - - - - - - - -
the general location and extent of fores water supply, sanitary and drainage fa important to the development of the con- municipalities within the county in any advise the board of chosen freeholders expenditures. Per State of NJ Municipal components of a municipal Master Pla Further, all zoning ordinances must be The Land Use Department and Engine Update. Capital Improvement Plan Comment: The Administrator is responsible for th Disaster Debris Management Plan Comment: December 2020- adopted Floodplain or Watershed Plan Comment: The Engineering Department is respon Stormwater Management Plan Comment: • The Stormwater Management rules (N. the required components of regional at design and performance standards for include groundwater recharge, runoff consideration, the use of nonstructural impervious surfaces, minimizing the us requirements for groundwater recharge of major development to be located wit without prior authorization from the D	cilities, or the protounty. The county pla matters whatsoever with respect to the and Use Law (M and requires that consistent with the ering Department a Yes is plan. Yes sible for this plan in Yes J.A.C. 7:8) rules we domunicipal stormy new (proposed) dev puantity controls, an stormwater manage e of stormwater runog hin or to discharge epartment under the	as, and open-development ection of urban developmenting board shall enco- which may concern the formulation of development formulation of development (LUL) L. 1975, s. 2, eff each municipality preper Master Plan or will not re responsible for this p Local State & Local County & Local County & Local County & Local compliance with Code Local ere published in the Feb water management plan elopment. The design a nd runoff quality control es, preserving natural a f quantity control, storm runoff from the major a e Flood Hazard Area Co	ent areas for pui ment, and such urage the co-op e integrity of the ment programs a Aug 1, 1976 40: are a master plat t be benefitted fr olan in complian No No No Chapter 275-3. Yes Pruary 2, 2004 N s and establish in nd performance ls. The rules em ling minimizing lrainage feature mwater runoff qu levelopment into ontrol Act Rules	rposes of conserv other features as eration of the loc county master pl and budgets for c 55D-28 provides n and update it er om a presumption ce with the 2010 - - No 4. U Register. These the stormwater must standards for new phasize, as a prind disturbance, minut s, etc. The rules a tality control, and a 300-foot ripar , N.J.A.C. 7:13.	vation, food and may be al an and to apital the required very 6 years. n of validity. Master Plan - - - - - - - - - - - - - - - - - - -





		Authority that		been integra	s of the HMP ted into your ances/plans?
	Do you have this? (Yes/No)	enforces (Federal, State, Regional, County, Local)	Is this State Mandated?	If yes- how? Describe in comments.	If no - add Mitigation Action #, if applicable.
<ul> <li>The Phase II New Jersey Pollutant Disc. 7:14A) were published in the February 2 associated with existing stormwater run as required under the Federal Clean Wa operate small municipal separate storm municipalities, certain public complexes or maintain highways. The permit progr nonpoint source pollutant loads from the ordinances (litter control, pet waste, will management plan and implementing ora basin cleaning); implementing solids an education component.</li> <li>The Township's Stormwater Management</li> </ul>	2, 2004, NJ Registe off. The NJPDES re- tter Act. These NJF sewer systems, kno- such as universitie am establishes the ese sources. The St- dlife feeding, prop- linance(s); requirir d floatables contro	r. These NJPDES rules ules establish a regulate PDES rules govern the i won as MS4s. Under thi es and hospitals, and St Statewide Basic Requiren atewide Basic Requiren er waste disposal, etc.); g certain maintenance l; locating discharge po	are intended to ory program for ssuance of perm s program, perm ate, interstate an ements that mus ents include me the developmer activities (such	address and redu existing stormwa- its to entities than nits must be secur nd federal agenci- st be implementea easures such as: t to of a municipal s as street sweeping	ice pollutants iter discharges own or eed by es that operate to reduce he adoption of stormwater g and catch
Urban Water Management Plan	No	N/A	No	No	-
Comment:					
Habitat Conservation Plan           Comment: The US Fish and Wildlife Service has provide the provided of the			No anning docume	No nt for the Wallkil	- l River
Economic Development Plan	No	N/A	No	No	-
Comment:					
Shoreline Management Plan	No	N/A	No	No	-
Comment:.					
Community Wildfire Protection Plan	No	N/A	No	No	-
Comment:					
Community Forest Management Plan	No	N/A	No	No	-
Comment:					
Transportation Plan	Yes	Local	No	No	-
Comment: The Township's Master Plan incorporate	es a Circulation Ele	ement.			
Agriculture Plan	No	N/A	No	No	-
Comment:					
Climate Action Plan	No	N/A	No	No	-
Comment:					
Tourism Plan	No	N/A	No	No	-
Comment:					
Business Development Plan	No	N/A	No	No	-
Comment:					
Other: Open Space Plan	Yes	Local	No	No	-
Comment: • The Land Use Department and the Plan. • Part 2 of the Master Plan includes Park.	•	• • •			
Response/Recovery Planning Comprehensive Emergency Management Plan					
Comprehensive Emergency Management Plan (CEMP) / Emergency Operations Plan (EOP) Comment:	Yes	Local	Yes	Yes	
Each county and municipality in the State     necessary to implement the plan. Each E					



		Authority that		been integra	s of the HMP ited into your ances/plans?	
	<b>Do you have</b> this? (Yes/No)	enforces (Federal, State, Regional, County, Local)	Is this State Mandated?	If yes- how? Describe in comments.	If no - add Mitigation Action #, if applicable.	
<ul> <li>Emergency Planning Guidelines have been adopted by the State Office of Emergency Management and shall be evaluated at such subsequent scheduled review of the State Emergency Operations Plan. L.1989, c.222, s.19.</li> <li>The Office of Emergency Management Coordinator is responsible for this plan in compliance with the Emergency Operations Plan.</li> </ul>						
Threat & Hazard Identification & Risk Assessment (THIRA)	Yes	Local	No	Yes		
Comment:						
Post-Disaster Recovery Plan	No	N/A	No	No	-	
Comment:						
Continuity of Operations Plan	Yes	Local	No	Yes		
Comment:						
Public Health Plan	No	N/A	No	No	-	
Comment:						
Other: Stream Corridor Management Plan	No	N/A	No	No	-	
Comment: • This plan follows Code Chapter 330-Art	ticle XII.					

### Table 9.23-4. Development and Permitting Capability

Criterion	Response
Does your jurisdiction issue development permits? - If no, who does? If yes, which department?	Yes Building Department and Planning/Zoning
Does your jurisdiction have the ability to track permits by hazard area?	No
Does your jurisdiction have a buildable lands inventory? -If yes, please describe briefly. -If no, please quantitatively describe the level of buildout in the jurisdiction.	Yes

# ADMINISTRATIVE AND TECHNICAL CAPABILITY

The table below summarizes potential staff and personnel resources available to the Township of Vernon.

### Table 9.23-5. Administrative and Technical Capabilities

Staff/Personnel Resource	Available?	Department/Agency/Position
Administrative Capability		
Planning Board	Yes	Vernon Township Land Use Board
Mitigation Planning Committee	No	
Environmental Board / Commission	Yes	Vernon Township Environmental Commission
Open Space Board / Committee	No	
Economic Development Commission / Committee	Yes	Vernon Township Economic Development Advisory Committee
Warning Systems / Services (reverse 911, outdoor warning signals)	No	
Maintenance program to reduce risk	No	
Mutual aid agreements	Yes	
Technical/Staffing Capability		





Staff/Personnel Resource	Available?	Department/Agency/Position
Planners or engineers with knowledge of land development and land management practices	Yes	Engineer/Planner
Engineers or professionals trained in building or infrastructure construction practices	Yes	Engineer
Planners or engineers with an understanding of natural hazards	Yes	Engineer
Staff with training in benefit/cost analysis	No	
Staff with training in green infrastructure	Yes	Engineer/Planner
Staff with education/knowledge/training in low impact development	Yes	Engineer/Planner
Surveyor	No	
Stormwater engineer	Yes	Cory Stoner (Harold Pellow & Associates)
Personnel skilled or trained in GIS applications	No	
Local or state water quality professional	No	
Scientist familiar with natural hazards in local area	No	
Emergency manager	Yes	Ken Clark, Emergency Management Coordinator
Watershed planner	No	
Environmental specialist	No	
Grant writers	No	
Resilience Officer	No	
Other: NFIP Floodplain Administrator	Yes	Construction Official (contracted service)

#### FISCAL CAPABILITY

The table below summarizes financial resources available to the Township of Vernon.

# Table 9.23-6. Fiscal Capabilities

Financial Resource	Accessible or Eligible to Use?
Community Development Block Grants (CDBG, CDBG-DR)	No
Capital Improvements Project Funding	Yes
Authority to Levy Taxes for Specific Purposes	Yes
User Fees for Water, Sewer, Gas or Electric Service	Sewer only
Incur Debt through General Obligation Bonds	Yes
Incur Debt through Special Tax Bonds	No
Incur Debt through Private Activity Bonds	No
Withhold Public Expenditures in Hazard-Prone Areas	No
State-Sponsored Grant Programs	Yes
Development Impact Fees for Homebuyers or Developers	No
Clean Water Act 319 Grants (Nonpoint Source Pollution)	No
Other: Open Space Acquisition Funding Programs	Yes

#### EDUCATION AND OUTREACH CAPABILITY

The table below summarizes the education and outreach resources available to the Township of Vernon.





Criterion	Response
Do you have a public information officer or communications office?	No
Do you have personnel skilled or trained in website development?	Yes- individual contractor
Do you have hazard mitigation information available on your website? -If yes, briefly describe.	OEM Facebook page—daily weather
Do you use social media for hazard mitigation education and outreach? -If yes, briefly describe.	Yes- OEM Facebook page
Do you have any citizen boards or commissions that address issues related to hazard mitigation? -If yes, briefly describe.	No
Do you have any other programs already in place that could be used to communicate hazard-related information? If yes, briefly describe.	No

## Table 9.23-7. Education and Outreach Capabilities

#### **COMMUNITY CLASSIFICATIONS**

The table below summarizes the classifications for community programs available to the Township of Vernon.

## Table 9.23-8. Community Classifications

Program	Participating?	Classification	Date Classified
Community Rating System	No	N/A	N/A
Building Code Effectiveness Grading Schedule (BCEGS)	No	N/A	N/A
Public Protection (Fire ISO Protection Class)	Yes	5x	Update to 3y
Storm Ready Certification	No	N/A	N/A
Firewise Community Classification	No	N/A	N/A
Sustainable Jersey	Yes	Bronze	11/3/2017

#### **ADAPTIVE CAPACITY**

Adaptive capacity is defined as "the ability of systems, institutions, humans and other organisms to adjust to potential damage, to take advantage of opportunities, or respond to consequences" (IPCC 2014). In other words, it describes a jurisdiction's current ability to adjust to, protect from, or withstand a hazard event. This term is often discussed in reference to climate change; however, adaptive capacity also includes an understanding of local capacity for adapting to current and future risks and changing conditions. The table below summarizes the adaptive capacity for each hazard and the jurisdiction's rating.

#### Table 9.23-9. Adaptive Capacity of Climate Change

Hazard	Adaptive Capacity (Capabilities) - High/Medium/Low
Dam Failure	Moderate
Disease Outbreak	Moderate
Drought	Moderate
Earthquake	Moderate
Flood	Moderate
Geologic	Moderate





Adaptive Capacity (Capabilities) - High/Medium/Low
Moderate
Strong
Moderate

Notes:

High = Capacity exists and is in use; Medium = Capacity may exist, but is not used or could use some improvement;

Low = Capacity does not exist or could use substantial improvement; Unsure = Not enough information is known to assign a rating.

#### NATIONAL FLOOD INSURANCE PROGRAM

This section provides specific information on the management and regulation of the regulatory floodplain.

## Table 9.23-10. National Flood Insurance Program Compliance

Criterion	Response
What local department is responsible for floodplain management?	Building
Who is your floodplain administrator? (name, department/position)	Construction Official (contracted service to Harold Pellow & Associates)
Are any certified floodplain managers on staff in your jurisdiction?	No
What is the date that your flood damage prevention ordinance was last amended?	September 12 <sup>th</sup> 2011
Does your floodplain management program meet or exceed minimum requirements? -If exceeds, in what ways?	The program meets minimum requirements set by FEMA and the State.
When was the most recent Community Assistance Visit or Community Assistance Contact?	July 27, 1994
Does your jurisdiction have any outstanding NFIP compliance violations that need to be addressed? -If so, state what they are.	No
Are any RiskMAP projects currently underway in your jurisdiction? If so, state what they are.	No
Do your flood hazard maps adequately address the flood risk within your jurisdiction? -If no, state why.	Yes
Does your floodplain management staff need any assistance or training to support its floodplain management program? - If so, what type of assistance/training is needed?	No
Does your jurisdiction participate in the Community Rating System (CRS)? -If yes, is your jurisdiction interested in improving its CRS Classification? -If no, is your jurisdiction interested in joining the CRS program?	No
How many flood insurance policies are in force in your jurisdiction?* -What is the insurance in force? -What is the premium in force?	26 policies
How many total loss claims have been filed in your jurisdiction?* -How many claims are still open or were closed without payment? -What were the total payments for losses?	18 claims \$119,012 in payments





Criterion	Response
Do you maintain a list of properties that have been damaged by flooding?	No
Do you maintain a list of property owners interested in flood mitigation?	No
*According to FEMA statistics as of October 13, 2020	· · ·

Reference: FEMA 2020

#### **ADDITIONAL AREAS OF EXISTING INTEGRATION**

- The Division of Planning and Zoning and the Township's Land Use Board consider the Hazard Mitigation Plan and the information contained therein and will use the plan when updating the Township's Master Plan.
- The Township has taken steps to ensure the continuity of operations of municipal operations and infrastructure.

# 9.23.5 Hazard Event History Specific to the Jurisdiction

Sussex County has a history of hazard events, as detailed in Section 4 (Risk Assessment) of this plan. A summary of historical events is provided in each of the hazard profiles in Section 4.3 (Hazards of Concern) and includes a chronology of events that affected Sussex County and its jurisdictions. The Township of Vernon's history of federally-declared (as presented by FEMA) and significant hazard events (as presented in NOAA-NCEI) is consistent with that of Sussex County. Table 9.22-11 provides details regarding municipal-specific loss and damages the jurisdiction experienced during hazard events. Information provided in the table below is based on reference material or local sources.

Date(s) of Event	Event Type (disaster declaration if applicable)	Sussex County Designated?	Summary of Event	Summary of Local Damages and Losses
January 22, 2016 - January 24, 2016	DR-4264: Severe Winter Storm and Snowstorm	Yes	A major nor'easter, produced record snowfall and blizzard conditions in parts of New Jersey on January 23 <sup>rd</sup> and 24th.	Excessive clean up costs
January 20, 2020 and continuing	EM-3451, DR- 4488: COVID- 19 Pandemic	Yes	The coronavirus pandemic resulted in the need for shutdowns and social distancing and mask requirements.	Excessive unbudgeted costs for PPE to Emergency Services. Tax revenue down and municipal center closed 5 weeks
Tropical Storm Isais (8/4/20)	DR-4574-NJ	Yes	A major tropical storm produced excessive winds and storm damage August 4, 2020	Clean up costs in excess of \$120,000.00
Jan 31-Feb 2, 2021	Severe Winter storm	No	A major winter snow event that dropped 30+ inches of snow in blizzard conditions.	Clean up Costs in excess of \$100,000.00

# Table 9.23-11. Hazard Event History

\*According to FEMA statistics as of October 13, 2020 Reference: FEMA 2020

# 9.23.6 Jurisdiction-Specific Vulnerabilities and Hazard Ranking

The hazard profiles in Section 4 (Risk Assessment) provide detailed information regarding each plan participant's vulnerability to the identified hazards. Refer to Section 4.2 (Methodology and Tools) and Section 4.4 (Hazard Ranking) for a detailed summary for the Township of Vernon risk assessment results and data used to determine the hazard ranking discussed later in this section.





# HAZARD AREA EXTENT AND LOCATION

Hazard area extent and location maps were generated for the Township of Vernon that illustrate the probable areas impacted within the municipality. These maps are based on the best available data at the time of the preparation of this plan and are adequate for planning purposes. Maps have been generated only for those hazards that can be clearly identified using mapping techniques and technologies and for which the Township of Vernon has significant exposure.

#### **REPETITIVE FLOOD LOSSES**

The following summarizes the repetitive and severe repetitive flood losses in the Township of Vernon.

- Number of repetitive loss (RL) properties: 2
- Number of severe repetitive loss (SRL) properties: 0
- Number of RL/SRL properties that have been mitigated: 0

\*According to FEMA statistics as of October 13, 2020

## **CRITICAL FACILITIES AND LIFELINES**

The table below identifies critical facilities and lifelines in the community located in the 1-percent and 0.2-percent floodplain.

		Expo	sure
Name	Туре	1% Event	0.2% Event
Dorothy Henry Library Branch	Shelter	Y	Y
Canistear Reservoir #2 Dam	Dam	Y	Y
Lake Wanda Dam	Dam	Y	Y
Kohout Lake Dam	Dam	Y	Y
Hickory Park Dam	Dam	Y	Y

#### Table 9.23-12. Critical Facilities and Lifelines Flood Exposure

Source: Sussex County Planning Partnership 2020 Note:

\*Identified lifeline

# **IDENTIFIED ISSUES AND PROBLEM AREAS**

The jurisdiction did not identify any problem areas in the Township.

#### HAZARD RANKING

This section summarizes the jurisdiction's primary hazards of concern based on identified problems, impacts and the results of the risk assessment as presented in Section 4 (Risk Assessment). The ranking process involves an assessment of the likelihood of occurrence for each hazard; its potential impacts on people, property, and the economy; community capability and changing future climate conditions. This input supports the development of mitigation actions, targeting those hazards with the highest level of concern.

As discussed in Section 4.4 (Hazard Ranking), each plan participant may have differing degrees of risk exposure and vulnerability compared to Sussex County as a whole. Therefore, the Township of Vernon ranked each hazard's degree of risk as it pertains to their community factoring in their capabilities to withstand impacts and





rebound after the event. The table below summarizes the hazard rankings of potential hazards for the Township of Vernon. The Township of Vernon has reviewed the Sussex County hazard ranking table and has provided input to its individual results to reflect the relative risk of the hazards of concern to the community. During the review of the hazard ranking, the Township of Vernon indicated the following reasons why hazard rankings have changed since the 2016 HMP:

• Geologic hazards were reduced to a "Medium" rank from "high" due to low event frequency and impact.

Dam Failure	Disease Outbre	reak Drought		Earthquake		Flood		Geologic						
Medium	Medium	Mediun	lium Low		Medium Low Me		Medium		Medium		.ow Medium		Medium	Medium
Hazardous Materials	Hurricane and Tropical Storm	Invasive Species	ľ	Nor'Easter		ere ther	Severe Winter Weather	Wildfire						
Medium	High	Medium			High		High		High		High	Medium		

## Table 9.23-13. Township of Vernon Hazard Ranking

# 9.23.7 Mitigation Strategy and Prioritization

This section discusses past mitigations actions and status, describes proposed hazard mitigation initiatives, and provides action prioritization.

## PAST MITIGATION INITIATIVE STATUS

The following table summarizes the jurisdiction's progress on their mitigation strategy identified in the 2016 HMP. Actions that are carried forward as part of this plan update are included in Table 9.22-15 and Table 9.22-16 with prioritization. Previous actions that are now on-going programs and capabilities are indicated as such in the following table and can also be found under 'Capability Assessment' presented previously in this annex.

# Table 9.23-14. Status of Previous HMP Mitigation Actions

2016 Action Number Action Description			Status (In Progress, No	Include in the 2021 HMP Update?			
		Responsible Party	Progress, Ongoing Capability, or Completed)	Check if Yes	Enter 2021 HMP Action #		
Vernon- 1 (new)	Utilize the Hazard Mitigation Plan (HMP) when updating the Comprehensive Master Plan; consider including hazard identification, hazard zones risk assessment information, and hazard mitigation goals as identified in the HMP. Further, the findings and recommendation of the HMP will be considered during any future site plan review processes.	Planning	Ongoing Capability				





			Status (In Progress, No		the 2021 HMP odate?
201	l6 Action Number Action Description	Responsible Party	Progress, Ongoing Capability, or Completed)	Check if Yes	Enter 2021 HMP Action #
Vernon- 2 (old #2)	When replacing the roof of the Vernon Valley Police Department building on Church Street, ensure that it meets the current snow load standards.	Police Chief	Completed		
Vernon- 3 (old #3)	When replacing the roof of the Lounsberry Hollow School building on Sammis Road, ensure that it meets the current snow load standards.	School Board Administrator	Completed		
Vernon- 4 (old #4)	When replacing the roof of the High School building on Route 565, ensure that it meets the current snow load standards.	School Board Administrator	Completed		
Vernon- 5 (old #5)	Implement the Fire Wise Program throughout the township.	OEM Coordinator	No Progress	Х	2021- VernonTwp- 003
Vernon- 6 (old #6)	When replacing the roof of the Glen Meadows School building on Sammis Road, ensure that it meets the current snow load standards.	School Board Administrator	Completed		
Vernon- 7 (old #7)	When replacing the roof of the Cedar Mountain School building on Sammis Road, ensure that it meets the current snow load standards.	School Board Administrator	Completed		
Vernon- 8 (old #8)	When replacing the roof of the Rolling Hill School building on Sammis Road, ensure that it meets the current snow load standards.	School Board Administrator	Completed		
Vernon- 9 (old #9)	When replacing the roof of the Walnut Ridge School building on Route 517, ensure that it meets the current snow load standards.	School Board Administrator	Completed		
Vernon- 10 (old #10)	Stormwater management system upgrade and improvement along Maple Grange Road and Vernon Crossing Road.	DPW	Completed		
Vernon- 11 (old #12)	Stormwater management system along Tenneco Pipeline.	DPW	Completed		
Vernon- 12 (old #13)	Harden SES Americom building located on route 517 and Edsel Drive to FEMA 361 Standards.	Facility Administrator	No progress		
Vernon- 13	Conduct all-hazards public education and outreach program for hazard mitigation	OEM Coordinator in	Ongoing capability		

\_\_\_\_\_





			Status (In Progress, No	Include in the 2021 HMP Update?			
2016 Action Number Action Description		Responsible Party	Progress, Ongoing Capability, or Completed)	Check if Yes	Enter 2021 HMP Action #		
(old #14)	and preparedness. This will include providing better information regarding hazard risks and high-hazard areas in the Township.	coordination with County OEM					
Vernon- 14 (new)	Ensure continuity of operations at critical facilities, municipal buildings, and infrastructure. At this time, the following was identified: Develop an action plan to improve the damage resistance of utilities (electricity, communications) throughout the Township.	Township with support from utility providers	Ongoing capability				

# **PROPOSED HAZARD MITIGATION INITIATIVES FOR THE PLAN UPDATE**

The Township of Vernon participated in a risk assessment workshop in October 2020 in which detailed information was provided about assets exposed and vulnerable to the identified hazards of concern. The Township of Vernon participated in a mitigation action workshop in November 2020 and was provided a Mitigation Toolbox that included a mitigation catalog developed specifically for Sussex County and its hazards of concerns; challenges and opportunities identified during the capability and risk assessments; mitigation funding sources, and the following FEMA publications to use as a resource as part of their comprehensive review of all possible activities and mitigation measures to address their hazards: FEMA 551 *Selecting Appropriate Mitigation Measures for Floodprone Structures* (March 2007) and FEMA *Mitigation Ideas – A Resource for Reducing Risk to Natural Hazards* (January 2013). Section 6 (Mitigation Strategy) and Appendix F (Mitigation Strategy Supplement) provide a more complete description of the Mitigation Toolbox and its resources.

Table 9.22-15 summarizes the comprehensive-range of specific mitigation initiatives the Township of Vernon would like to pursue in the future to reduce the effects of hazards. Initiatives are dependent upon available funding (grants and local match availability) and can be modified or omitted at any time based on the occurrence of new hazard events and changes in municipal priorities. Both the four FEMA mitigation action categories and the six CRS mitigation action categories are listed in the table below to further demonstrate the wide-range of activities and mitigation measures selected.

As discussed in Section 6 (Mitigation Strategy), 14 evaluation/prioritization criteria are used to complete the prioritization of mitigation initiatives. For each new mitigation action, a numeric rank is assigned (-1, 0, or 1) for each of the 14 evaluation criteria to assist with prioritizing actions as *High*, *Medium*, or *Low*. The table below summarizes the evaluation of each mitigation initiative, listed by action number.

Table 9.22-16 provides a summary of the prioritization of all proposed mitigation initiatives for this HMP update.





## Table 9.23-15. Proposed Hazard Mitigation Initiatives

Initiative Number	Mitigation Initiative Name	Description of the Problem and Solution	New or Existing Assets?	Hazard(s ) to be Mitigated	Goals Met	Lead and Support Agencies	Potential Funding Sources	Estimated Benefits	Estimated Cost	Timeline	Priority	Mitigation Category	CRS Category
-		<b>Problem</b> : During the current COVID-19 pandemic, the Township did not have an adequate supply of personal protective equipment (PPE) for municipal staff. Without proper PPE, it puts municipal staff and residents at risk to the spread of infectious diseases.	N/A	Disease Outbreak	BRIC, e NJDCA, protect Township ion	BRIC, e NJDCA, protect Township ion thi			NJDCA, Township				
	Acquisition/Pan demic Response	<b>Solution:</b> The Township will purchase PPE to create a stockpile for municipal staff. This will include gloves, masks, gowns, antibacterial handwash, antiviral cleaning solutions, sanitizers, and misters. This equipment can be used for the COVID-19 pandemic response as well as future infectious disease outbreaks, such as pandemic influenza.			1, 2, 3, 6	Township OEM	Budget, FEMA Assistance to Firefighters Grant	from disease s; decreas e risk of spread	\$75,0 00	n 2 ye ars	Hig h	LPR	PR, ES
2021- Vernon 002	Vegetation Management Planning and Implementation	<ul> <li>Problem: Vernon experiences frequent storm damage from downed trees. The Township's roads are surrounded by vegetation over-growth throughout the Township's 68 square miles. County Route 515, one of the Township's busiest roads, is particularly impacted by downed trees. The Township has identified that 14 miles of vegetation management is needed to reduce impacts from trees to utility and vehicle right-of-ways. During storm events, delays of up to six hours are reported due to trees in the road.</li> <li>Solution: The Township proposes to develop a proactive vegetation management plan and contract with a vegetation management company to prioritize vegetation removal, implement best practices, and cutback overgrown and dead vegetation to reduce impacts of downed trees.</li> </ul>	New	Hurricane and Tropical Storm; Nor'easter; Severe Storm; Severe Winter Storm; Wildfire	1, 2, 3, 6	Sussex County; Vernon Township DPW	BRIC; HMGP; Township Funds;	Enhanc ed utility of roads and decreas ed freque ncy of power outage followi ng hazard events	\$2 millio n	Wi thi thr ee ye ars	Hig h	LPR	PR, ES
2021- Vernon- 003	Firewise Program Participation	<b>Problem</b> : The national Firewise USA® recognition program provides a collaborative framework to help	Both	Wildfire	1, 2, 3, 4, 5	Township OEM and	Township Budget, Staff Time	Helps Towns hip	\$10,0 00+	Wi thi n	Hig h	LPR, EAP	PI, ES







Initiative Number	Mitigation Initiative Name	Description of the Problem and Solution neighbors in a geographic area get organized, find direction, and take action to increase the ignition resistance of their homes and community and to reduce wildfire risks at the local level. The	New or Existing Assets?	Hazard(s ) to be Mitigated	Goals Met	Lead and Support Agencies Fire Department	Potential Funding Sources	Estimated Benefits wildfir e safety	Estimated Cost	Timeline	Priority	Mitigation Category	CRS Category
		Township is currently not part of the Firewise program. Solution: The Township will follow the proper steps in applying for and becoming a Firewise community. This includes forming a board/committee, obtaining a wildfire risk assessment, developing an action plan, and hosting outreach events and programs. The application will be completed online.						efforts; access to fundin g and assista nce					
2021- Vernon- 004	Update Flood Damage Prevention Ordinance	<ul> <li>Problem: The Township's current flood damage prevention ordinance was last adopted in 2011. It currently does not have a freeboard requirement and does not meeting New Jersey's minimum requirement.</li> <li>Solution: The Township will update its flood damage prevention ordinance to meet the New Jersey requirement of one foot of freeboard.</li> </ul>	New and Existing	Flood	1, 2	Township Administrat ion, Constructio n Official	Township budget	Meet state standar ds, reduce future flood risk	Staff time	6 m on ths	Hig h	LPR	PR

Notes:

#### Acronyms and Abbreviations:

- CAV Community Assistance Visit
- CRS Community Rating System
- DPW Department of Public Works
- FEMA Federal Emergency Management Agency
- FPA Floodplain Administrator
- HMA Hazard Mitigation Assistance
- N/A Not applicable
- NFIP National Flood Insurance Program
- OEM Office of Emergency Management

#### Potential FEMA HMA Funding Sources:

- BRICBuilding Resilient Infrastructure and CommunitiesFMAFlood Mitigation Assistance Grant Program
- HMGP Hazard Mitigation Grant Program

#### Timeline:

*The time required for completion of the project upon implementation* 

<u>Cost:</u> The estimated cost for implementation.

#### Benefits:

A description of the estimated benefits, either quantitative and/or qualitative.

#### Mitigation Category:

- Local Plans and Regulations (LPR) These actions include government authorities, policies or codes that influence the way land and buildings are being developed and built.
- Structure and Infrastructure Project (SIP) These actions involve modifying existing structures and infrastructure to protect them from a hazard or remove them from a hazard area. This could
  apply to public or private structures as well as critical facilities and infrastructure. This type of action also involves projects to construct manmade structures to reduce the impact of hazards.
- Natural Systems Protection (NSP) These are actions that minimize damage and losses and preserve or restore the functions of natural systems.



• Education and Awareness Programs (EAP) – These are actions to inform and educate citizens, elected officials, and property owners about hazards and potential ways to mitigate them. These actions may also include participation in national programs, such as StormReady and Firewise Communities.

CRS Category:

- Preventative Measures (PR) Government, administrative or regulatory actions, or processes that influence the way land and buildings are developed and built. Examples include planning and zoning, floodplain local laws, capital improvement programs, open space preservation, and storm water management regulations.
- Property Protection (PP) These actions include public activities to reduce hazard losses or actions that involve (1) modification of existing buildings or structures to protect them from a hazard or (2) removal of the structures from the hazard area. Examples include acquisition, elevation, relocation, structural retrofits, storm shutters, and shatter-resistant glass.
- Public Information (PI) Actions to inform and educate citizens, elected officials, and property owners about hazards and potential ways to mitigate them. Actions include outreach projects, real estate disclosure, hazard information centers, and educational programs for school-age children and adults.
- Natural Resource Protection (NR) Actions that minimize hazard loss and preserve or restore the functions of natural systems. Actions include sediment and erosion control, stream corridor restoration, watershed management, forest and vegetation management, and wetland restoration and preservation.
- Structural Flood Control Projects (SP) Actions that involve the construction of structures to reduce the impact of a hazard. Structures include dams, setback levees, floodwalls, retaining walls, and safe rooms.
- Emergency Services (ES) Actions that protect people and property during and immediately following a disaster or hazard event. Services include warning systems, emergency response services, and the protection of essential facilities.





A

Table 9.23-16. Summary of Evaluation and Action Priorities

Initiative Number 001	Mitigation Initiative Name PPE Acquisition/Pandemic	- Life Safety	<ul> <li>Property</li> <li>Protection</li> </ul>	L Cost Effectiveness	- Technical	- Political	- Legal	0 Fiscal	- Environmental	- Social	- Administrative	- Multi-Hazard	Timeline	Agency Champion	Other Community	Total	High / Medium / Low High
	Response Vegetation Management	1	0	1	1	1			-			1	1	1	1	12	
002	Planning and Implementation	1	1	1	1	1	1	0	0	1	1	1	1	1	1	12	High
003	Firewise Program Participation	1	1	1	1	1	1	0	1	1	1	1	1	1	1	13	High
004	Update Flood Damage Prevention Ordinance	1	1	1	1	1	1	0	1	1	1	1	1	1	1	13	High

Notes: Section 6 (Mitigation Strategy) conveys guidance on prioritizing mitigation actions.

Low (0-4), Medium (5-8), High (9-14).

This action has been identified as being of highest importance to the municipality and an action that the municipality would like to complete as soon as funding is received.

Tt



Hazard	Prevention	Property Protection	Public Education and Awareness	Natural Resource Protection	Emergency Services	Structural Projects	Climate Resilient	Community Capacity Building
Dam Failure								
Disease Outbreak	х				Х			
Drought								
Earthquake								
Flood	Х							
Geologic								
Hazardous Materials								
Hurricane and Tropical Storm	Х				х			
Invasive Species								
Nor'Easter	Х				Х			
Severe Weather	Х				X			
Severe Winter Weather	Х				х			
Wildfire	Х		X		Х			

## Table 9.23-17. Analysis of Mitigation Actions by Hazard and Category

Note: Section 6 (Mitigation Strategy) provides for an explanation of the mitigation categories.

high ranked hazard

ORANGE medium ranked hazard

YELLOW low ranked hazard



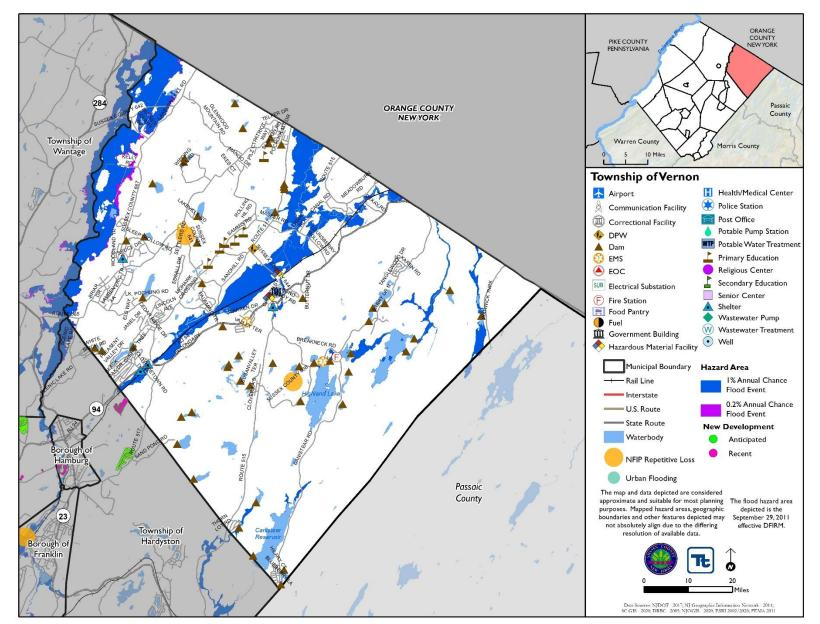


Figure 9.23-1. Township of Vernon Hazard Area Extent and Location Map 1



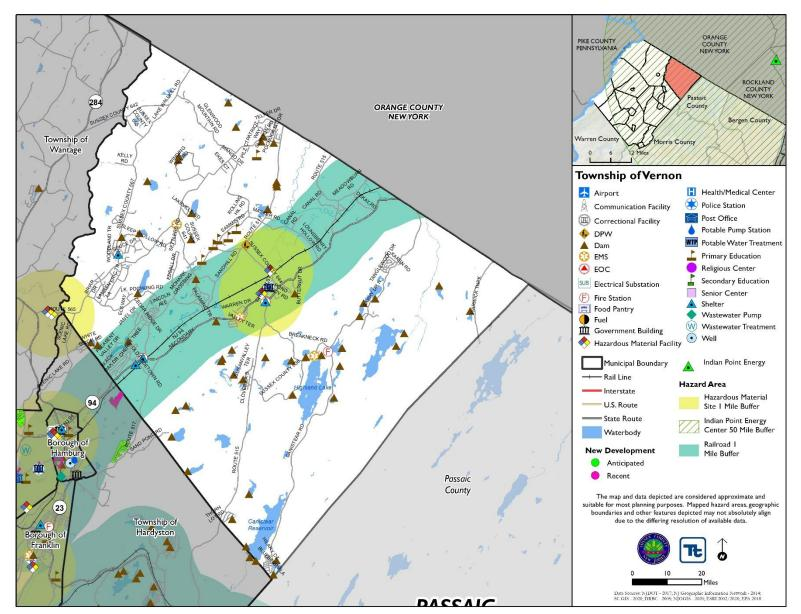
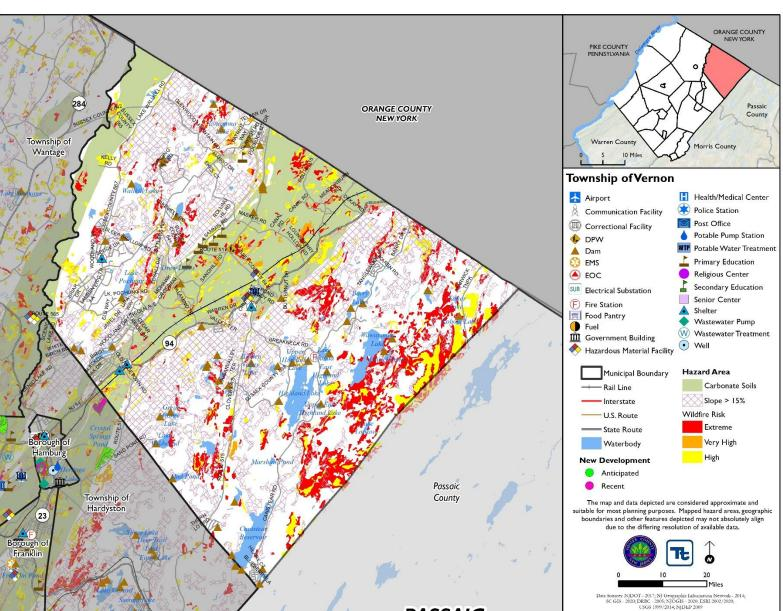


Figure 9.23-2. Township of Vernon Hazard Area Extent and Location Map 2





DACCAIC

#### Figure 9.23-3 Township of Vernon Hazard Area Extent and Location Map 3



	А	ction W	orkshee	t					
Project Name:	PPE Stockpile								
Project Number:	2021-Vernon-001	2021-Vernon-001							
Risk / Vulnerability									
Hazard(s) of Concern:	Disease Outbreak								
Description of the Problem:During the current COVID-19 pandemic, the Township did not have an adequate supply of personal protective equipment (PPE) for municipal staff. Without proper PPE, it puts municipal staff and residents at risk to the spread of infectious diseases. This equipment can be used for the COVID-19 pandemic response as well as future infectious disease outbreaks, such as pandemic influenza.									
	Action or Proje		ded for lı	mplementation					
<b>Description of the</b> <b>Solution:</b> The Township will purchase PPE to create a stockpile for municipal staff. This will include gloves, masks, gowns, antibacterial handwash, antiviral cleaning solutions, sanitizers, and misters.									
Is this project related to a ( Lifeline?									
Level of Protection:	PPE			ted Benefits avoided):	Increase protection from diseases; decrease risk of spread				
Useful Life:	Supply needs to be rep after use	placed	Goals M	let:	1, 2, 3, 6				
Estimated Cost:	\$50,000		Mitigat	ion Action Type:	Local Plans and Regulations				
	Plan	for Imp	lementa	tion					
Prioritization:	High			d Timeframe for nentation:	Within 2 years				
Estimated Time Required for Project Implementation:	1 year			ial Funding	BRIC, NJDCA, Township Budget, FEMA Assistance to Firefighters Grant				
Responsible Organization:	Township OEM		Mechar in Impl	lanning nisms to be Used ementation if any:	Hazard Mitigation, Emergency Management				
	Three Alternatives	s Consid							
	Action		E	stimated Cost	Evaluation				
Alternatives:	No Action Shut down during d outbreak events			\$0 N/A	Current problem continues Loss of continuity of operations				
	Rely on county/state/ distribution			\$0	Supply not guaranteed				
	Progress Re	port (fo	r plan ma	aintenance)					
Date of Status Report:									
Report of Progress:									
Update Evaluation of the Problem and/or Solution:									

\_\_\_\_\_



Action Worksheet					
Project Name:	PPE Stockpile				
Project Number:	2021-Vernon-001				
Criteria	Numeric Rank (-1, 0, 1)	Provide brief rationale for numeric rank when appropriate			
Life Safety	1	Protects life from disease outbreak			
<b>Property Protection</b>	0				
Cost-Effectiveness	1	Cost-effective project			
Technical	1	Technically feasible project			
Political	1				
Legal	1	The Township has the legal authority to conduct the project.			
Fiscal	0	Project will require funding support.			
Environmental	1				
Social	1	Project would help protect families from disease outbreak events			
Administrative	1				
Multi-Hazard	1	Disease Outbreak			
Timeline	1				
Agency Champion	1	ОЕМ			
Other Community Objectives	1				
Total	12				
Priority (High/Med/Low)	High				

\_\_\_\_\_





	Α	ction W	orkshee	t				
Project Name:	Vegetation Manageme	ent Plann	ing and I	nplementation				
Project Number:	2021-Vernon-002							
	Ri	sk / Vul	nerabilit	y				
Hazard(s) of Concern:	Hurricane and Tropical S	Hurricane and Tropical Storm; Nor'easter; Severe Storm; Severe Winter Storm; Wildfire						
Description of the Problem:Vernon experiences frequent storm damage from downed trees. The surrounded by vegetation over-growth throughout the Township's 68 Route 515, one of the Township's busiest roads, is particularly impacted Township has identified that 14 miles of vegetation management is new from trees to utility and vehicle right-of-ways. During storm events, de are reported due to trees in the road.					ship's 68 square miles. County impacted by downed trees. The nent is needed to reduce impacts			
	Action or Projec	t Inten	ded for II	nplementation				
Description of the Solution:	The Township proposes to develop a proactive vegetation management plan and contract with a vegetation management company to prioritize vegetation removal, implement best practices, and cutback overgrown and dead vegetation to reduce impacts of downed trees.							
Is this project related to a G	Critical Facility or	Yes		No 🖂				
Lifeline? Level of Protection:	РРЕ			ted Benefits avoided):	Enhanced utility of roads and decreased frequency of power outage following hazard events			
Useful Life:	Supply needs to be rep after use	olaced	Goals M	let:	1, 2, 3, 6			
Estimated Cost:	\$2 million		Mitigat	ion Action Type:	Local Plans and Regulations			
	Plan	for Imp	lementa					
Prioritization:	High			l Timeframe for ientation:	Within 3 years			
Estimated Time Required for Project Implementation:	1 year			al Funding	BRIC; HMGP; Township Funds			
Responsible Organization:	Township DPW/Contr	actor	Mechai	lanning nisms to be Used ementation if any:	Hazard Mitigation, Emergency Management			
	Three Alternatives	Consid						
	Action No Action		E:	stimated Cost \$0	Evaluation           Current problem continues			
Alternatives:	Ad-hoc vegetation management		High	Continued damage/less efficient use of resources				
	Vegetation manager	on		\$2 million	Proactive management			
	Progress Rep	oort (fo	r plan m	aintenance)				
Date of Status Report:								
Report of Progress:								
Update Evaluation of the Problem and/or Solution:								





Action Worksheet							
Project Name:	Vegetation Management H	Planning and Implementation					
Project Number:	2021-Vernon-002						
Criteria	Numeric Rank (-1, 0, 1)	Provide brief rationale for numeric rank when appropriate					
Life Safety	1	Protects life from disease outbreak					
Property Protection	1						
Cost-Effectiveness	1	Cost-effective project					
Technical	1	Technically feasible project					
Political	1						
Legal	1	The Township has the legal authority to conduct the project.					
Fiscal	0	Project will require funding support.					
Environmental	0						
Social	1	Project would help protect families from disease outbreak events					
Administrative	1						
Multi-Hazard	1	Multiple types of storm/wind events					
Timeline	1						
Agency Champion	1	County; Township OEM/PW					
Other Community Objectives	1						
Total	10						
Priority (High/Med/Low)	High						